UITP 113th TUL Meeting and Workshop 23rd May: Technical visit itinerary

Time	Activity
14:15	Depart Ibis Hotel, walk to Stratford Station (optional)
14:30	Depart Stratford Underground Station: Central Line, Westbound to Chancery Lane
15:00	CityMapper SmartRide to Blackfriars Underground Station
15:30	CycleSuperhighway guided tour
16:00	Depart Blackfriars Underground Station: District Line, Eastbound to Mile End then Central Line, Eastbound to Stratford
16:45	Queen Elizabeth Olympic Park guided tour
18:00	Technical visit finish Drinks reception start, TfL offices, 5 Endeavour Square
20:00	Dinner, Dar Marrakech, Stratford town centre (optional)

TfL stewards



Mike Keegan Starting point: Ibis Hotel lobby, depart 14:15 Tel: +44 7894785422

Caroline Murphy

Starting point: Stratford Station, depart 14:30 Tel: +44 7834450029





Margo Turner

Starting point: Stratford Station, depart 14:30 Tel: +44 7875848894

Hannah Glynn

Starting point: Stratford Station, depart 14:30 Tel: +44 7718119860



Meeting point: Stratford Station Depart: 14:30





- Please arrive 5–10 minutes before departure time
- Look for Margo, Caroline or Hannah
- There are several entrances to the station – we will be on the first floor entrance, up the stairs to the right of the street level entrance and before the pedestrian bridge to Westfield Stratford

Travel 1: Stratford to Chancery Lane

- From Stratford:
 - Central Line Westbound
 - 6 stops to Chancery Lane
 - Central line to Chancery Lane
 - 15 min Hide stops
 - Mile End Underground Station
 - Bethnal Green Underground Station
 - Liverpool Street Underground Station
 - Bank Underground Station
 - St. Paul's Underground Station

Stop 1: CityMapper SmartRide 15:00-15:15

We will take trip on <u>Smart Ride</u>, a new shared Demand Response van service, from Chancery Lane to Blackfriars. Smart Ride is operated by <u>CityMapper</u>, known already to many Londoners as the provider of the most popular public transport app here.

Damien from CityMapper will be with us to help and answer questions.



Time will be tight, and things will faster on the day it you have already downloaded the CityMapper app and set up Smart Ride. It will help you anyhow as you navigate around London on public transport. You will need to insert credit card details but there will be no charge for the ride on the day.

Stop 2: Cycle Superhighways 15:30-16:00

- The Cycle Superhighways are a series of largely segregated two-way cycle tracks
- We will learn about the challenges of planning and building the core routes through Central London

East-West Cycle Superhighway (CS3)

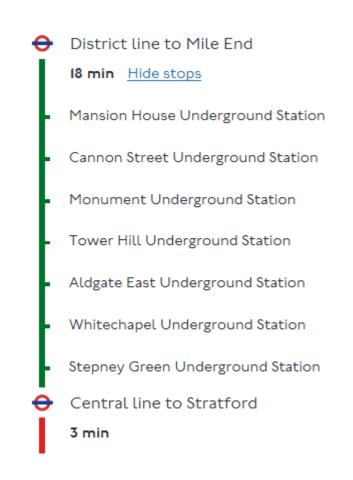
Tower Hill to Lancaster Gate

Route alignment

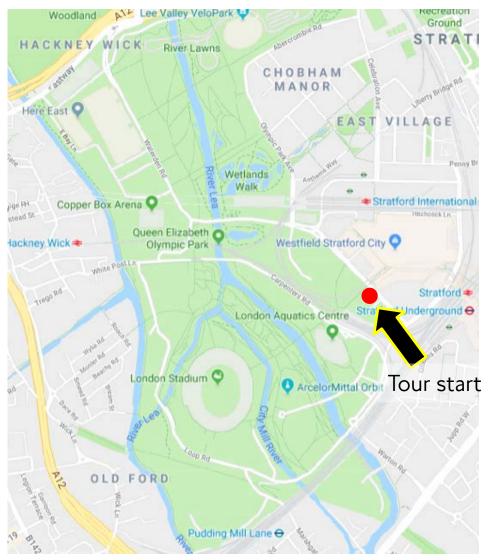


Travel 2: Blackfriars to Stratford

- From Blackfriars:
 - District Line Eastbound
 - 8 stops to Mile End
- Change trains at Mile End:
 - Central Line Eastbound
 - I stop to Stratford



Stop 3: Queen Elizabeth Olympic Park 16:45-18:00



- The Queen Elizabeth Olympic Park served as the centre for the 2012 London Olympics
- The London Legacy Development Corporation, who now run the site, will be giving us a tour focusing on the development of the site and the local area
- The tour will start and end at TfL's offices adjacent to the park, at 5 Endeavour Square

After the technical visit...


Please join us!

• 18:00-19:30

Drinks reception on our 10th floor terrace with views overlooking the QE Olympic Park (5 Endeavour Square)

• 20:00-?

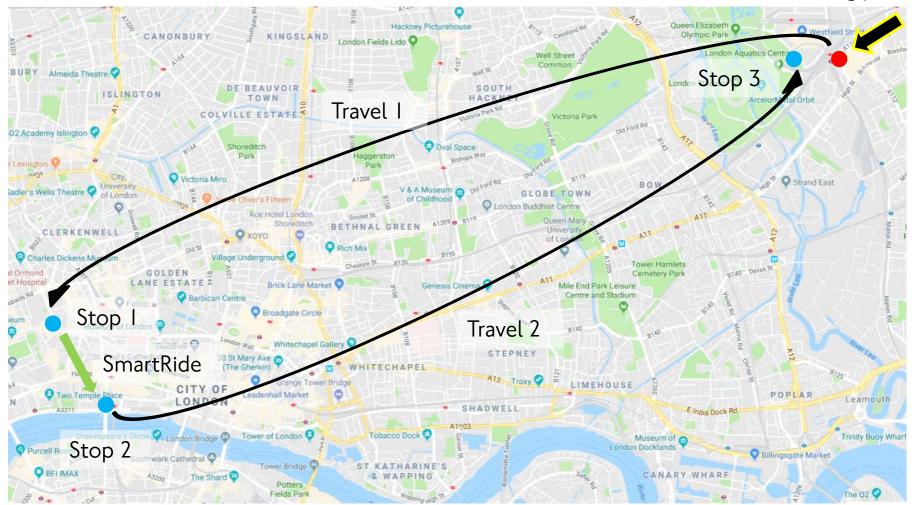
Dinner at Dar Marrakech in Stratford Town Centre – 403 High Street, E15 4QZ





Technical visit overview map

Meeting point



Stratford: local area map

